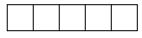



CATHOLIC SECONDARY SCHOOLS ASSOCIATION OF NEW SOUTH WALES



Centre Number



Student Number

## 2006 TRIAL HIGHER SCHOOL CERTIFICATE EXAMINATION

# Geography

Morning Session Thursday 10 August 2006

## **General Instructions**

- Reading time 5 minutes
- Working time 3 hours
- Write using blue or black pen
- Board-approved calculators may be used
- Use Multiple Choice Answer Sheet provided
- A Stimulus Booklet is provided with this paper
- Write your Centre Number and Student Number at the top of this page and page 5

Total marks – 100



Pages 2-4

#### 15 marks

- Attempt Questions 1-15
- Allow about 25 minutes for this section

Section II Pages 5-9

#### 25 marks

- Attempt Questions 16-19
- Allow about 45 minutes for this section

Section III Page 13

#### 60 marks

- Attempt Questions 20-22
- Allow about 1 hour and 50 minutes for this section

#### Disclaimer

Every effort has been made to prepare these 'Trial' Higher School Certificate Examinations in accordance with the Board of Studies documents, *Principles for Setting HSC Examinations in a Standards-Referenced Framework* (BOS Bulletin, Vol 8, No 9, Nov/Dec 1999), and *Principles for Developing Marking Guidelines Examinations in a Standards Referenced Framework* (BOS Bulletin, Vol 9, No 3, May 2000). No guarantee or warranty is made or implied that the 'Trial' Examination papers mirror in every respect the actual HSC Examination paper in any or all courses to be examined. These papers do not constitute 'advice' nor can they be construed as authoritative interpretations of Board of Studies intentions. The CSSA accepts no liability for any reliance use or purpose related to these 'Trial' question papers. Advice on HSC examination issues is only to be obtained from the NSW Board of Studies.

#### Section I 15 marks

#### Attempt Questions 1-15 Refer to the Stimulus Booklet Allow about 25 minutes for this section

Use the Multiple Choice Answer Sheet provided

#### Refer to Source B

- 1 Which industry employs the greatest number of people in Orbost?
  - (A) Retail trade
  - (B) Manufacturing
  - (C) Health and community services
  - (D) Agriculture, forestry, fishing and hunting
- 2 Which of the following statements best describes the informal economy of mega cities?
  - (A) Paid, regular work
  - (B) Casual and piecemeal work
  - (C) Unskilled, low paid manual work
  - (D) Work where taxes are not paid nor regulated by labour laws

#### Refer to Source D

- **3** What is the approximate area of the built up area of Orbost?
  - (A) 2000 m
  - (B)  $2 \text{ km}^2$
  - (C)  $20 \text{ km}^2$
  - (D)  $200 \text{ km}^2$

Refer to Source D

- 4 What is the local relief in AR 2930?
  - (A) 20 m
  - (B) 50 m
  - (C) 60 m
  - (D) 100 m

Refer to Source D

5 What is the general direction of flow of the Snowy River on the map extract?

- (A) North
- (B) South
- (C) North West
- (D) South East

Refer to Source D

- 6 If you were standing on the bridge at GR 280245, which of the following would you not be able to see?
  - (A) The hill in AR2918
  - (B) The cemetery in AR 2825
  - (C) Lake Corringle in AR 3117
  - (D) The township of Jarrahmond

Refer to Source D

- 7 What is the average gradient between GR 290150 and GR 292190?
  - (A) 1:5
  - (B) 1:50
  - (C) 1: 500
  - (D) 1: 5000

Refer to Source D

- 8 What is the dominant form of vegetation in AR 1414?
  - (A) Dense forest
  - (B) Pine plantation
  - (C) Scattered scrub
  - (D) Perennial swamp

Refer to Sources D

9 What is the bearing of the rifle range in AR 2928 from the cemetery in AR 2825?

- (A) 15°
- (B) 195°
- (C) North east
- (D) South west

10 Which of the following best describes the purpose of a cross section?

- (A) To show the slope of the land
- (B) To show the topography between two points on a map
- (C) To show variations in landuse between two points on a map
- (D) To show the difference in height between two points on a transect

Refer to Source E

- 11 Which of the following best describes the impact of a reduction in the population of Australian Bass in the Snowy River?
  - (A) Loss of biodiversity
  - (B) Loss of intrinsic values
  - (C) Loss of social and cultural values
  - (D) Loss of indigenous heritage values

Refer to Source G

- 12 Which of Australia's major commodity exports showed the greatest proportional increase from 2003-04 to 2004-05?
  - (A) Liquid natural gas
  - (B) Crude oil
  - (C) Iron, steel
  - (D) Beef, veal

Refer to Source G

- 13 What was the increase in Russia's Coal Exports from 2002 to 2003?
  - (A) 3 million tonnes
  - (B) 15 million tonnes
  - (C) 30 million tonnes
  - (D) 60 million tonnes

Refer to Source H

14 What was the total amount of coal exported from Australia in 2003?

- (A) 29%
- (B) 20.85 million tonnes
- (C) 208.5 million tonnes
- (D) 719 million tones
- **15** A developer proposes building a resort in an environmentally sensitive area. In order to assess the significance of any predicted change, which of the following should be completed?
  - (A) A Regional Environmental Plan (REP)
  - (B) An Ecological Dimension Report (EDR)
  - (C) A Geographical Information System (GIS)
  - (D) Environmental Impact Statement (EIS)



# CATHOLIC SECONDARY SCHOOLS ASSOCIATION OF NEW SOUTH WALES 2006 TRIAL HIGHER SCHOOL CERTIFICATE EXAMINATION

		Centre Number
Geogra Section II		
25 marks Attempt Qu Allow about	Student Number	
Use the Stim the spaces pr		Geography to answer Questions 16-18 in
Question 16	(3 marks)	Marks
Refer to Sou	rce B to answer Question 16	
and Barnsda • Agric • Man	compound bar graph and key showing le in 2001. Use the following three in culture, forestry, fishing and hunting ufacturing ural and recreational services	
0		1000
Employmen	t by Industry in Orbost (number)	
KEY		
	Agriculture, forestry, fishing an	d hunting
	Manufacturing	
	Cultural and recreational service	es

# Question 17 (7 marks)

#### Marks

Refe	er to Source C, D, E and F
(a)	Identify one of the human induced modifications to the Snowy River ecosystem. 1
(b)	Explain how one human induced modification increases the vulnerability of the Snowy River ecosystem. 6

#### Question 18 (8 marks)

Refer to the tables, *Global Banking Firm Locations* and *Global Advertising Firm Locations* below and your own knowledge to answer Question 18 a and b.

Major Centre	Intermediate Centre	Minor Centre
London (Great Britain)	Houston (USA)	New Delhi (India)
New York (USA)	Sydney (Australia)	Lisbon (Portugal)
Tokyo (Japan)	Shanghai (China)	Dublin (Ireland)
Frankfurt (Germany)	Singapore (Singapore)	Cairo (Egypt)

#### **Global Banking Firm Locations**

#### **Global Advertising Firm Locations**

Major Centre	Intermediate Centre	Minor Centre
New York (USA)	Athens (Greece)	Auckland (New Zealand)
Tokyo (Japan)	Frankfurt (Germany)	Cape Town (South Africa)
Paris (France)	Brussels (Belgium)	Sydney (Australia)
London (Great Britain)	Boston (USA)	Buenos Aires (Argentina)

Adapted from www.lboro.ac.uk/depaartments/gylgawc/rb/rbs/html

(a) Outline the spatial distribution of World Cities.

**Question 17 continues on page 8** 

2

Question 18 (continued)

(b) Account for the economic authority of World Cities.

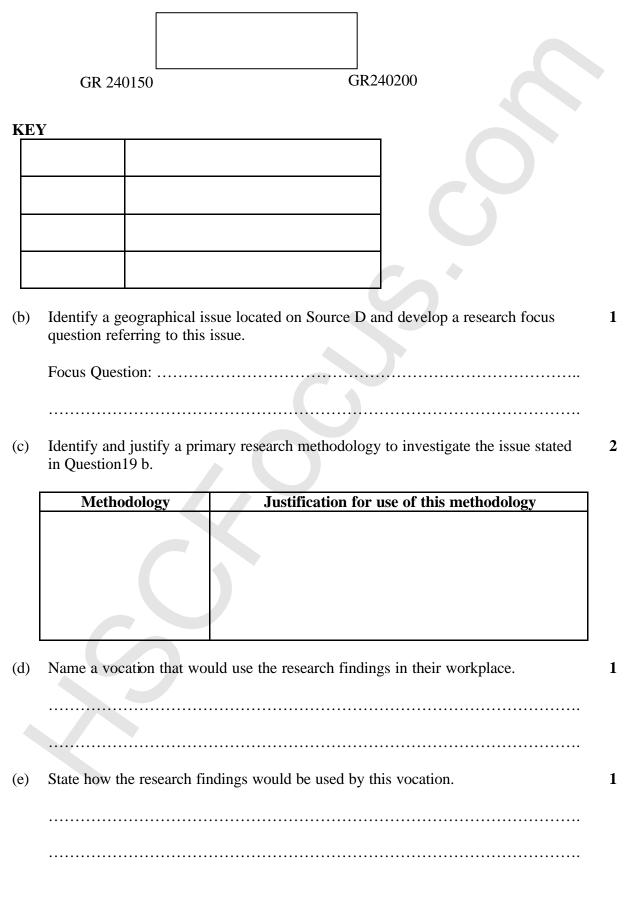
\_\_\_\_\_ \_\_\_\_\_ \_\_\_\_\_ ..... ..... \_\_\_\_\_ ..... ------

#### Marks

6

#### Question 19 (7 marks)

#### (a) Complete a vegetation transect and a key from GR 240150 and GR 240200



Marks

2

BLANK PAGE

BLANK PAGE

BLANK PAGE



CATHOLIC SECONDARY SCHOOLS ASSOCIATION OF NEW SOUTH WALES 2006 TRIAL HIGHER SCHOOL CERTIFICATE EXAMINATION

# Geography Section III

#### 60 marks Attempt Questions 20-22 Allow about 1 hour and 50 minutes for this section

Answer each question in a SEPARATE writing booklet.

In this section you will be assessed on how well you:

- present a sustained, logical and well-structured answer to the question
- communicate geographical information, ideas and issues
- refer to appropriate case studies, illustrative examples and the Stimulus Booklet where appropriate

#### Question 20 (20 marks)

Evaluate the traditional and contemporary management strategies of ecosystems at risk.

#### Question 21 (20 marks)

Compare one urban dynamic operating in a country town or suburb with an urban dynamic operating in Orbost evident in the Stimulus Booklet.

#### Question 22 (20 marks)

Describe and account for the nature, spatial distribution and future directions of an economic activity studied in a global context.

End of paper

1301-1

#### EXAMINERS

D Hamper co-convenor

S McLean co-convenor

W Beencke

J Gleeson

S Kerr

M Peacock

Wenona School Saint Ignatius' College, Riverview Consultant Pymble Ladies' Collge Wenona School Pymble Ladies' College